Belmont Forum

E-INFRASTRUCTURES & DATA MANAGEMENT Collaborative Research Action

VULnerability of Populations under Extreme Scenarios

vulpesproject.wix.com/vulpes

Rachid Cheddadi Université de Montpellier ISEM, CNRS UMR 5554 Montpellier, France rachid.cheddadi@um2.fr



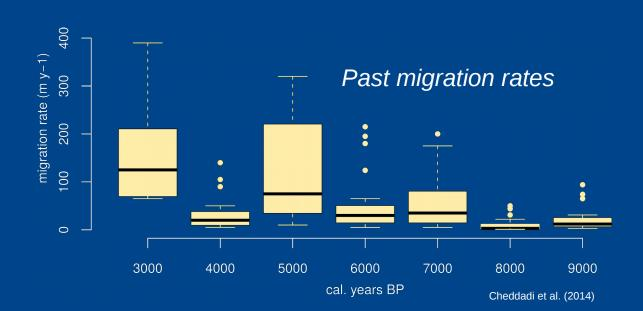
Scoping Workshop November 28-29, 2016 ANR, Paris

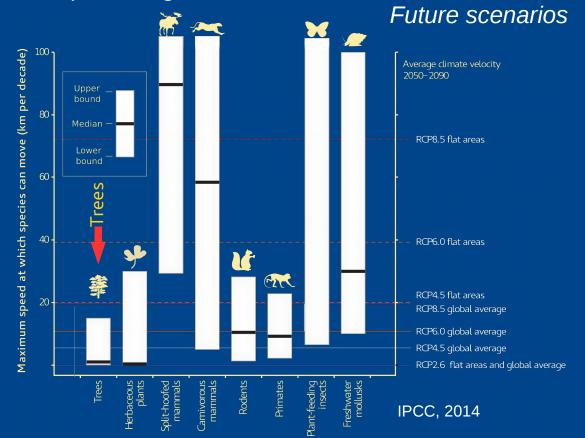


PROJECT DESCRIPTION

STARTED IN MAY 2016

The past migration rates of plant species were substantially slower (<u>~1 to 2km per decade</u>) than the rates that will be needed (<u>>10km per decade</u>) to track 21st-century warming



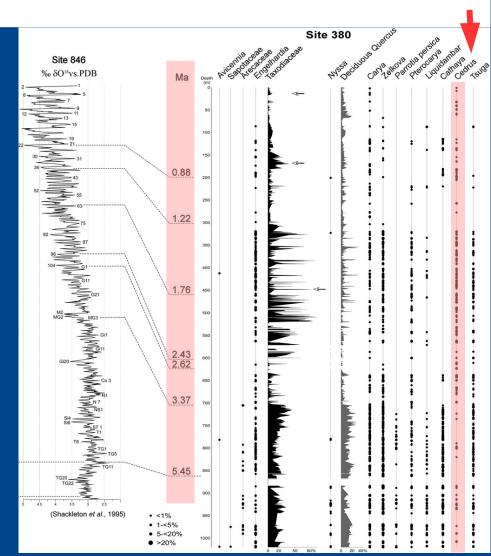


PROJECT DESCRIPTION

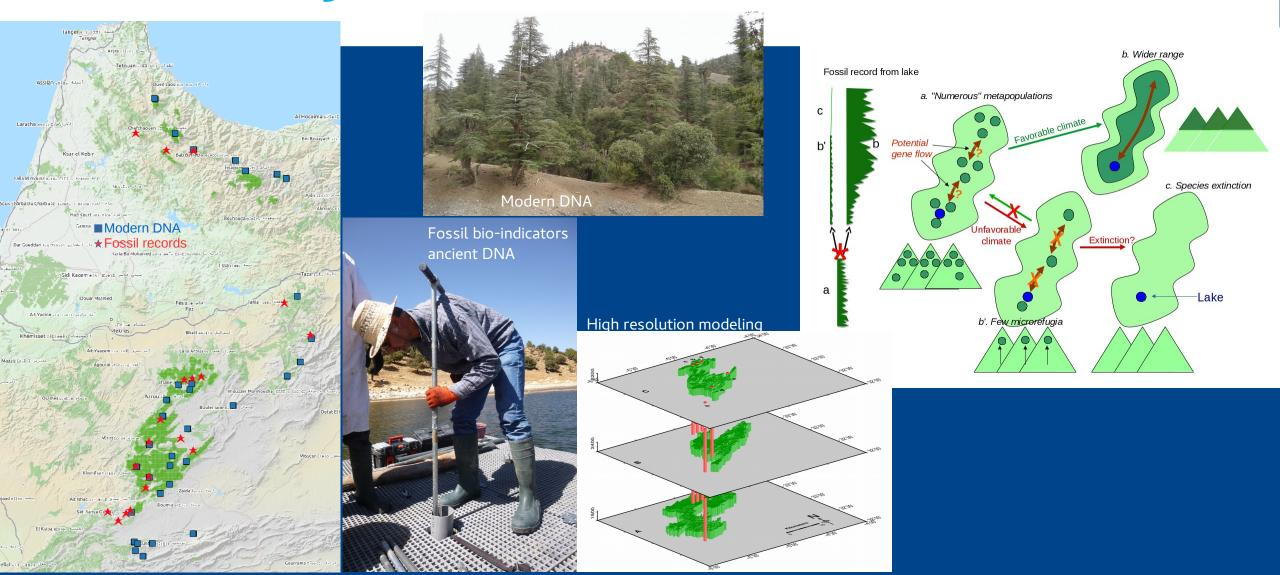
VULPES partners will investigate the potential persistence of mountainous tree species in a few spots within their current range over a period of several thousands of years. Some mountainous spots played the role of microrefugia for many species worldwide over several thousands of years.

VULPES AIMS AT IDENTIFYING THESE MICROREFUGIA FOR THE FUTURE PERSISTENCE OF SEVERAL MOUNTAINOUS TREE SPECIES IN <u>AFRICA</u>, <u>ASIA, AND SOUTH AMERICA</u> AND PROVIDING SOUND INFORMATION TO FOREST MANAGERS AND POLICY MAKERS.

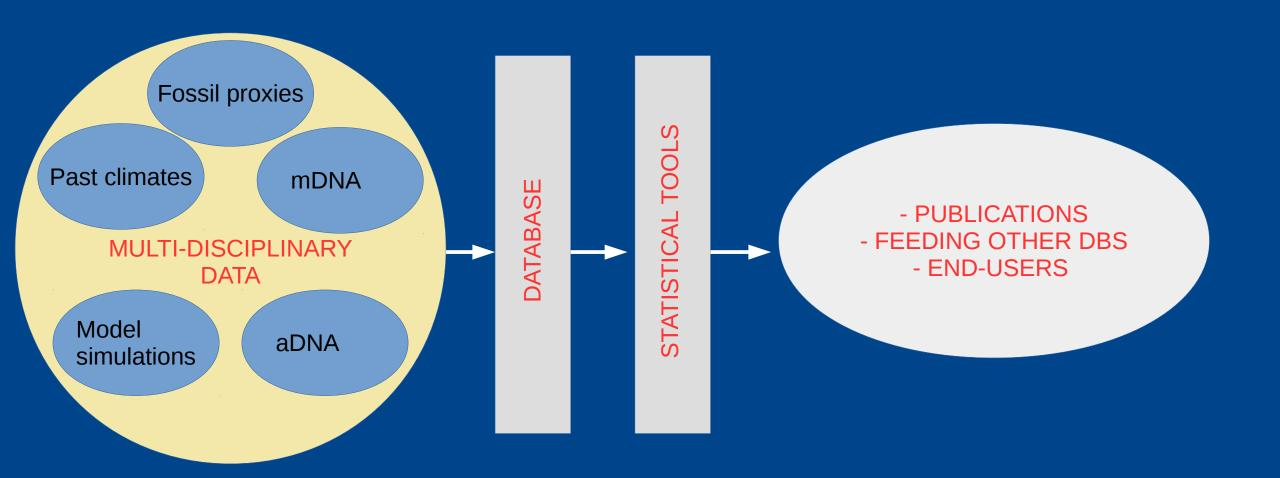
The microrefugia will be identified using fossil proxies, modern and ancient DNA and modelling tools.



PROJECT DESCRIPTION



E-INFRASTRUCTURES & DATA MANAGEMENT



E-INFRASTRUCTURE AND DATA MANAGEMENT ISSUES

VULPES PROJECT STARTED IN MAY 2016 (7 months)

The hurdles we will (probably) meet will concern:

- the modelling issues: Belgium is not part of the funding consortium but it is a partner ...

- the data handelling: our multi-disciplinary approach will bring very heterogenous datasets (DNA with edge-cutting techniques that will provide a huge amount of data, exteded climate datasets, high resolution simulations, fossil time series)

- statistics for both bio- and geo-statistics

EXPECTATIONS FROM E-I&DM CALL

Our project will certainely be valued if:

- we improve the modelling capacity (for performing different hind- and forecasting simulations, sensitivity tests, downscaling climate datasets to fit/explore our microrefugia etc...)

- we improve our statistical aspects (exchanges with other multi-disciplinary projects which have massive and different datasets?)